## Spring 2020 Call for PDA Letters of Interest

March 2020 Webinar Mark Shorett, MTC/ABAG

## Setting the Stage

Plan Bay Area 2050: Where We've Been, Where We're Going

# The **Plan Bay Area 2050 Blueprint** is a package of strategies designed to advance the regional vision.

Vision: Ensure by the year 2050 that the Bay Area is affordable, connected, diverse, healthy and vibrant for all.



- Transportation Investments & Strategies
- Housing Geographies & Strategies
- Economic Geographies & Strategies
- Environmental Strategies



3

## What requirements must the Plan meet?

While Plan Bay Area 2050 must meet many statutory requirements, these three are among the most critical:



### **Fiscal Constraint**

Under federal transportation planning regulations, the Plan must rely upon reasonably-expected revenues **Impact if Not Met:** federal and state agencies will reject the Plan's approval, triggering a conformity lapse

#### **Greenhouse Gas Reduction**

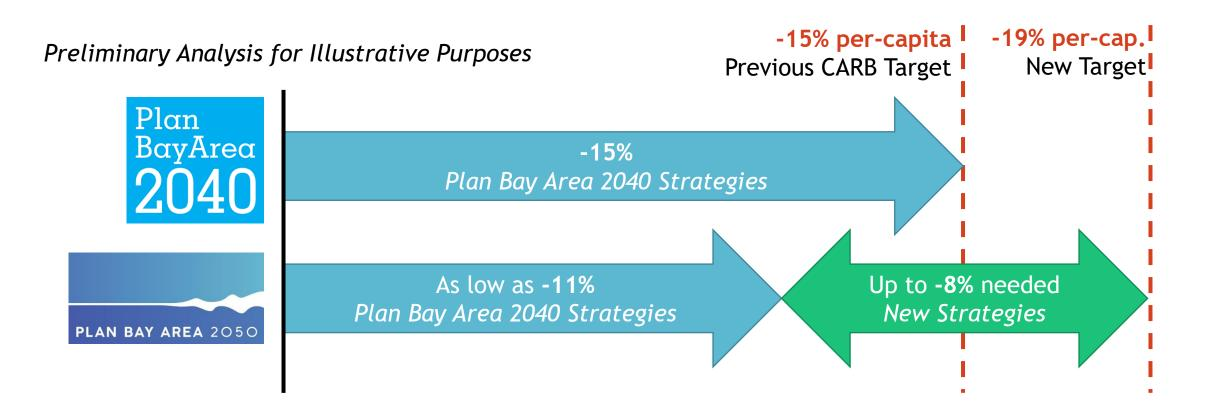
Under Senate Bill 375, Plan Bay Area 2050 must meet or exceed a recently-enhanced 19 percent per-capita GHG reduction target for light-duty vehicles by 2035. Impact if Not Met: region ineligible for select SB 1 funding

#### Housing at All Income Levels

Under Senate Bill 375, Plan Bay Area 2050 plan for sufficient housing for all income levels; RHNA must advance fair housing and ultimately be consistent with the Plan. Impact if Not Met: HCD may not approve RHNA



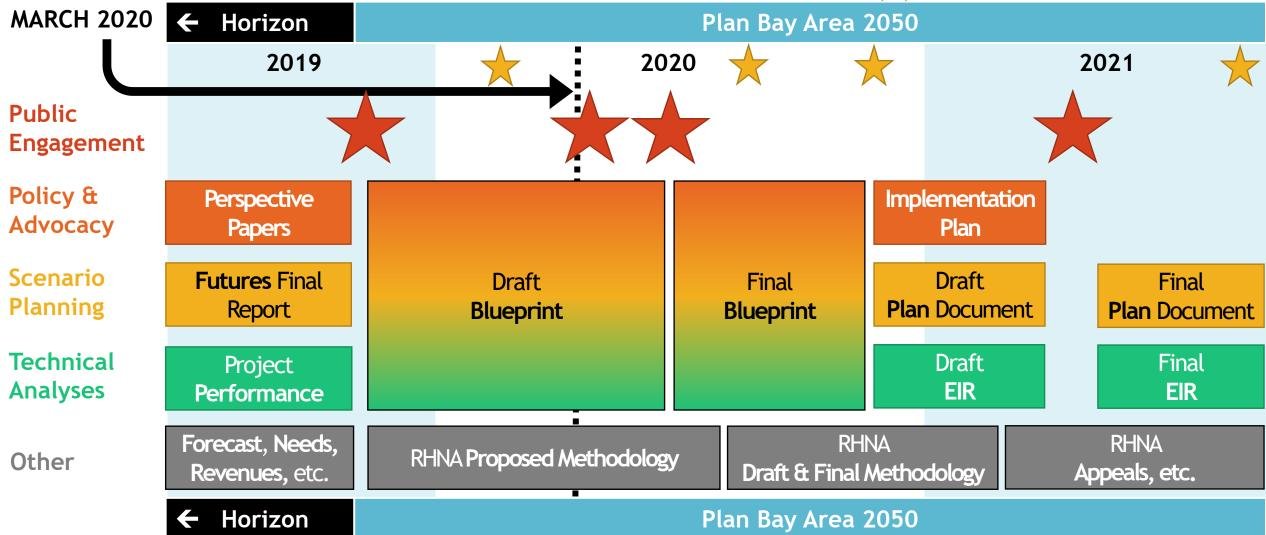
# Without bold new strategies, it may be very difficult to meet the more ambitious GHG target.





## What's the schedule for Plan Bay Area 2050?

= Major Policy Board Decisions



# What actions were taken by MTC and ABAG in February 2020 to advance the Draft Blueprint?



Adopt new Priority Conservation Areas, Priority Development Areas, and Priority Production Areas (ABAG Action Only)



1

Approve Growth Geographies for Analysis in the Draft Blueprint (MTC/ABAG Action)



# Approve Strategies for Analysis in the Draft Blueprint (MTC/ABAG Action)





### Growth Geographies for Draft Blueprint

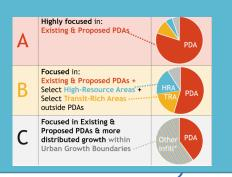


# What was the path to the approved Draft Blueprint Growth Geographies?



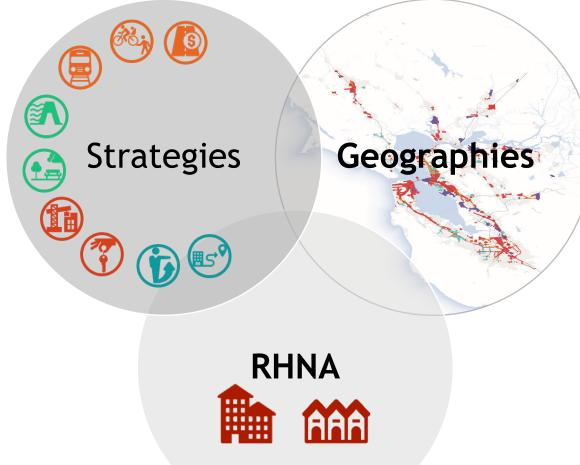
Approved Draft Blueprint Growth Geographies

#### **Options Discussion**





**Refresher:** the Strategies and Geographies for the Draft Blueprint are **designed to work in concert**; both are designed to **more closely align the Plan with RHNA**.



Today's webinar will not delve into the Draft Blueprint strategies or the RHNA process, but more information is available on the MTC, ABAG, and Plan Bay Area 2050 websites.



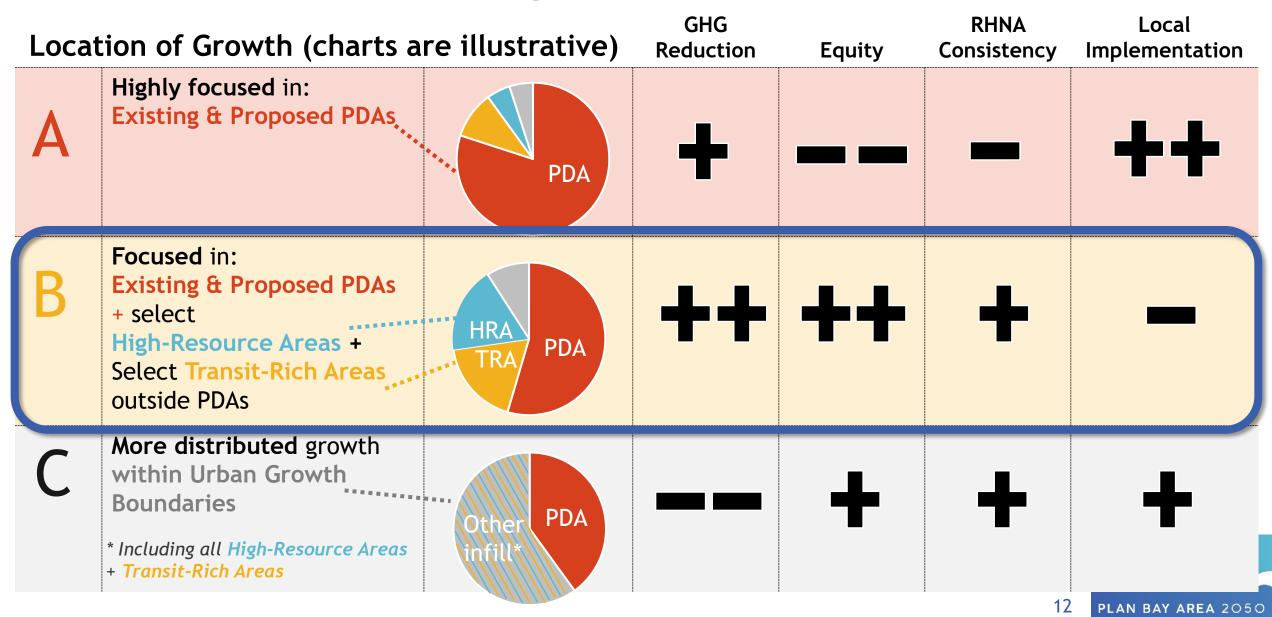
**Refresher:** What new priority areas were nominated by local jurisdictions in 2019?



In addition, MTC/ABAG staff worked with local jurisdictions & CTAs to ensure that all PDAs advanced into Plan Bay Area 2050 meet program guidelines for transit and local planning. Refer to maps on planbayarea.org for more information.



## **Refresher:** What options were identified?



### What geographies does **Option B** protect and prioritize?

<u>Prioritize</u>	Petaluma Fairfield
PDAs	Vallejo Richmond Antioc
PPAs	Walnut Cree San Oakland
TRAS: Frequent Regional Rail	Francisco San Mateo Fremon
All Other	PDAs PPAs San
HRAs*	Transit Rich Areas
* Applies to all jurisdictions <u>except</u> those that have already nominated more than 50% of PDA-eligible areas	High Resource Areas Some High Resource Areas are also Transit Rich Areas

Transit-Rich Areas generated by projects integrated in the Blueprint would be fused into this map as well.

Walnut Creek

Fremont

San José

Gilro

Santa Rosa



Unmitigated High Hazard Areas

Protect

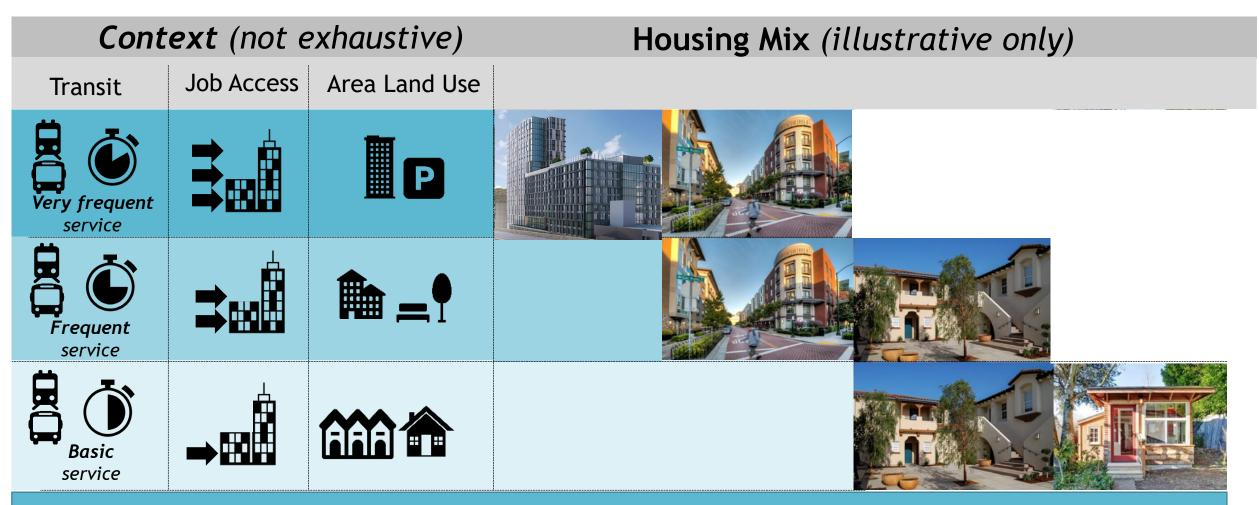
Areas outside

**Urban Growth** 

(including PCAs)

Boundaries

### What might this look like on the ground? Example: Housing



Included in all areas: essential local services and supportive transportation infrastructure



### Spring 2020 Final Call for PDAs + Growth Geographies for <u>Final</u> Blueprint

Í

## In addition to approving Growth Geographies and Strategies, ABAG directed staff to open up a final call for PDAs for Plan Bay Area 2050.



Adopt new Priority Conservation Areas, **Priority Development Areas**, and **Priority Production Areas** (ABAG Action Only)



Approve **Growth Geographies** for Analysis in the Draft Blueprint (MTC/ABAG Action)

Letter-of-Interest: Priority Development Area Spring 2020 Priority Develop	ment Area (PDA
Use this form to express jurisdictional interest in: a) establishing a new PDA; or b) modifying the boundaries of an existing PDA.	s interested in nominating n
Instructions: Complete this form and event its to glassify arrangements are along with a 15% signify affect the TSL based birth, and my define all tachments, by anaagen J deministrats. Resolutions for a single content on end are required for the TSL based birth, and guestions or the are required for the TSL based birth and the adopted or a sendered by May 31, 2020, with all agendized resolutions adopted by June 32, 2020.	
To find out what share of your jurisdictions if <i>DA</i> religible areas have been designated, <u>click here</u> .	Port Remain Adda
1: APPLICATION TYPE	National
I want to: Propose a new PDA Modify an existing PDA How to use this map:	1. 1. 1. 1. 1. 1. 1. 1. 1. 1. 1. 1. 1. 1
2: PDA DESIGNATION 1) Find the area you would like to designate a PDA. You can zoom into the	
Step One: Determine the designation for your PDA by reviewing this map. you wish to designate a PDA is not shown as eligible, complete Section 6. wish of the zoom bar.	2.49
Step Two: Check the appropriate box below:	
Transit-Rich Connected Community/High Resource Area 2) Determine the appropriate PDA	
Connected Community/Outside High Resource Area* designation for the area, based upon the Legend, To be eligible, the majority of	
*Also complete VMT-Reduction Letter of Confirmation, available here	
3: GENERAL PDA INFORMATION of the second state	
5. October 104 Information	
City or County: Date:	1
PDA Name: Acres: Priority Development Areas (March 2020)	
Staff Contact/Title:	
Email: Phone:	
Undesignated PDA-eligible Areas (March 2020)	

Open a final submission window for PDAs to be included in Plan Bay Area 2050, ending May 31, 2020.



) Letter of Interest Guide Map

## What does this mean for local jurisdictions?



For all jurisdictions in the Bay Area:

This is the **final opportunity** to **nominate a new PDA** (requires approval from City Council or Board of Supervisors) or to **expand the boundaries of an existing PDA** in advance of the Plan Bay Area 2050 Final Blueprint.



Specific to jurisdictions that have nominated less than 50 percent of the PDA-Eligible Areas:

This is an opportunity to exceed the 50 percent threshold by nominate a new PDA or expanding the boundaries of existing PDAs. This provides a critical local lens in identifying additional areas of your jurisdiction that are best suited for growth in the Final Blueprint.



## I'm interested! What do I need to do now?

1

Go to the PDA Call for Letters of Interest website.



Check if the area(s) you are interested in nominating is eligible for designation as a PDA, then complete the Letter .



By <u>May 31, 2020</u>, submit the Letter of Interest, GIS shapefile of the area's boundaries, and, if needed, a VMT-reduction form to <u>pdas@bayareametro.gov.</u>



For new PDAs, adopt a City Council or Board of Supervisors resolution; all resolutions must be received by <u>June 30, 2020</u>.



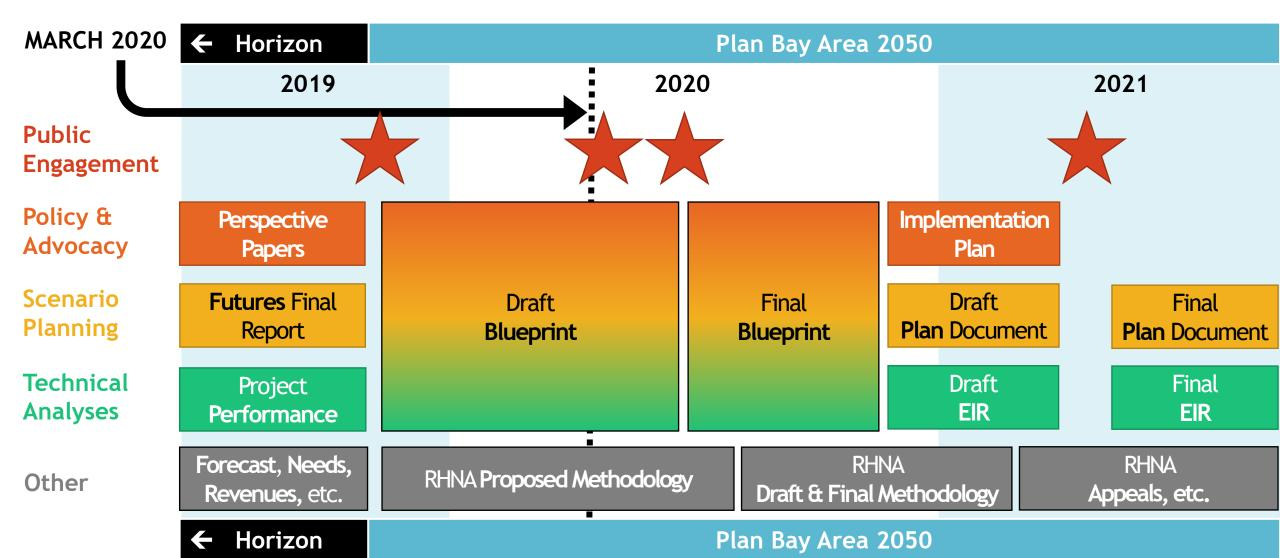


Letter-of-Interest: Priority Development Area
Use this form to express jurisdictional interest in: a) establishing a <u>new</u> PDA; or b) <u>modifying</u> the boundaries of <u>an existing</u> PDA.

Instructions: Complete this form and send it to <u>dussibuarsement or our</u> long with a GIs shapefile of the POA boundaries, and any additional attachments, by May 31, 2020. Forms may be signed by planning directors or city managers/administrators. Revolutions from a City Council or Board of Supervisors are required for <u>may</u> POAs, and matts be adopted or agendized by May 31, 2020, with all agendized resolutions adopted by June 30, 2020.

	1: APPLI	CATION TYPE		
l want to: 📃	ropose a new PDA	Modify an existing	PDA	
	2: PDA	DESIGNATION		
	ine the designation for y nate a PDA is not shown			
	the appropriate box belo ransit-Rich Conne connected Community/ o complete VMT-Reduc 3: GENERAL	ected Community/H Outside High Resou	rce Area*	
	51 OENEIGIE	DA INI DIGIGATION	Date:	
City or County:			Date:	
PDA Name:			Acres:	
Staff Contact/Tit	e:			
Email:		Phone:		

### New and expanded PDAs that meet program criteria will be **integrated into the Final Blueprint later this year.**



20

## **Questions**?

MTC/ABAG staff is available to help as part of this spring 2020 final call for Priority Development Areas.

*Website:* https://www.planbayarea.org/2050-plan/planbay-area-2050/spring-2020-priority-area-call-letters-interest

Send questions to: pdas@bayareametro.gov